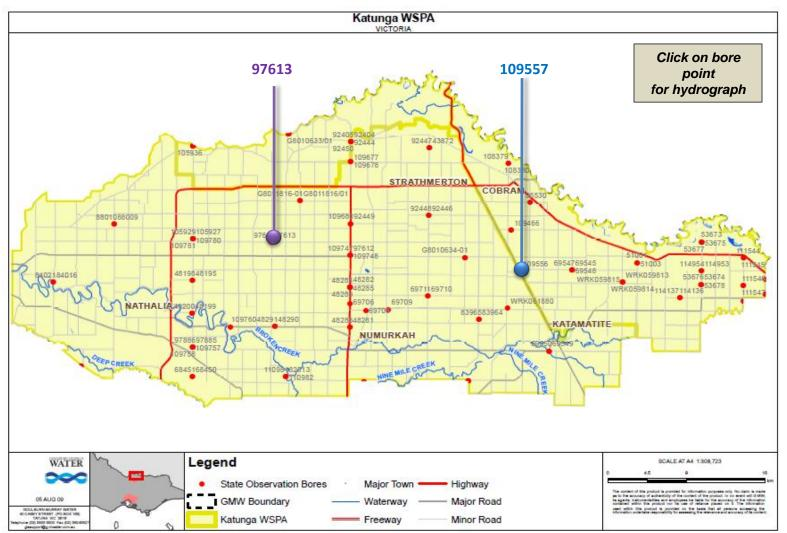


## Katunga WSPA

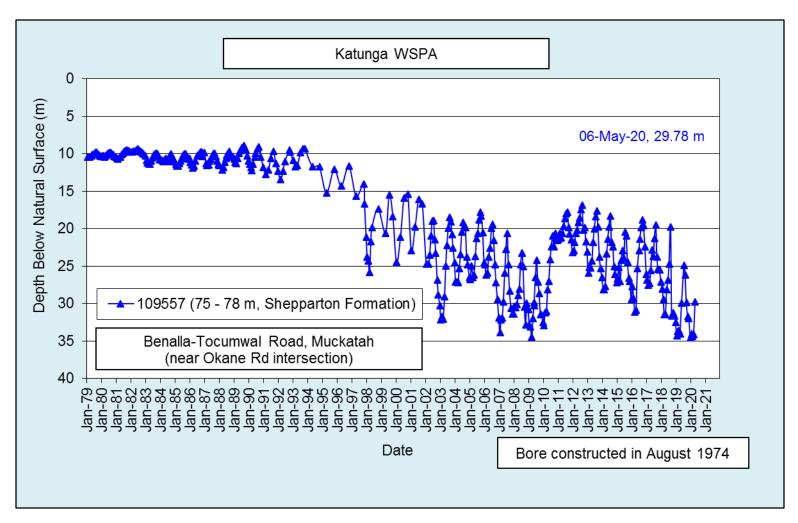
The graphs display levels from the Water Measurement Information System http://data.water.vic.gov.au

Hydrographs on the following pages are provided for key monitoring bores only. Updated 17/5/2019





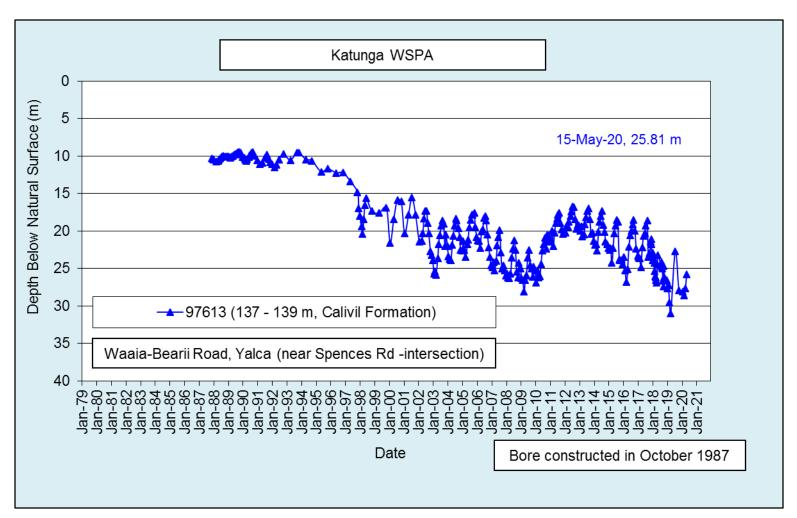
## Zone 1062



Return to map



## Zone 1062



Return to map